existing vehicle and pedestrian access

school bus
drop off

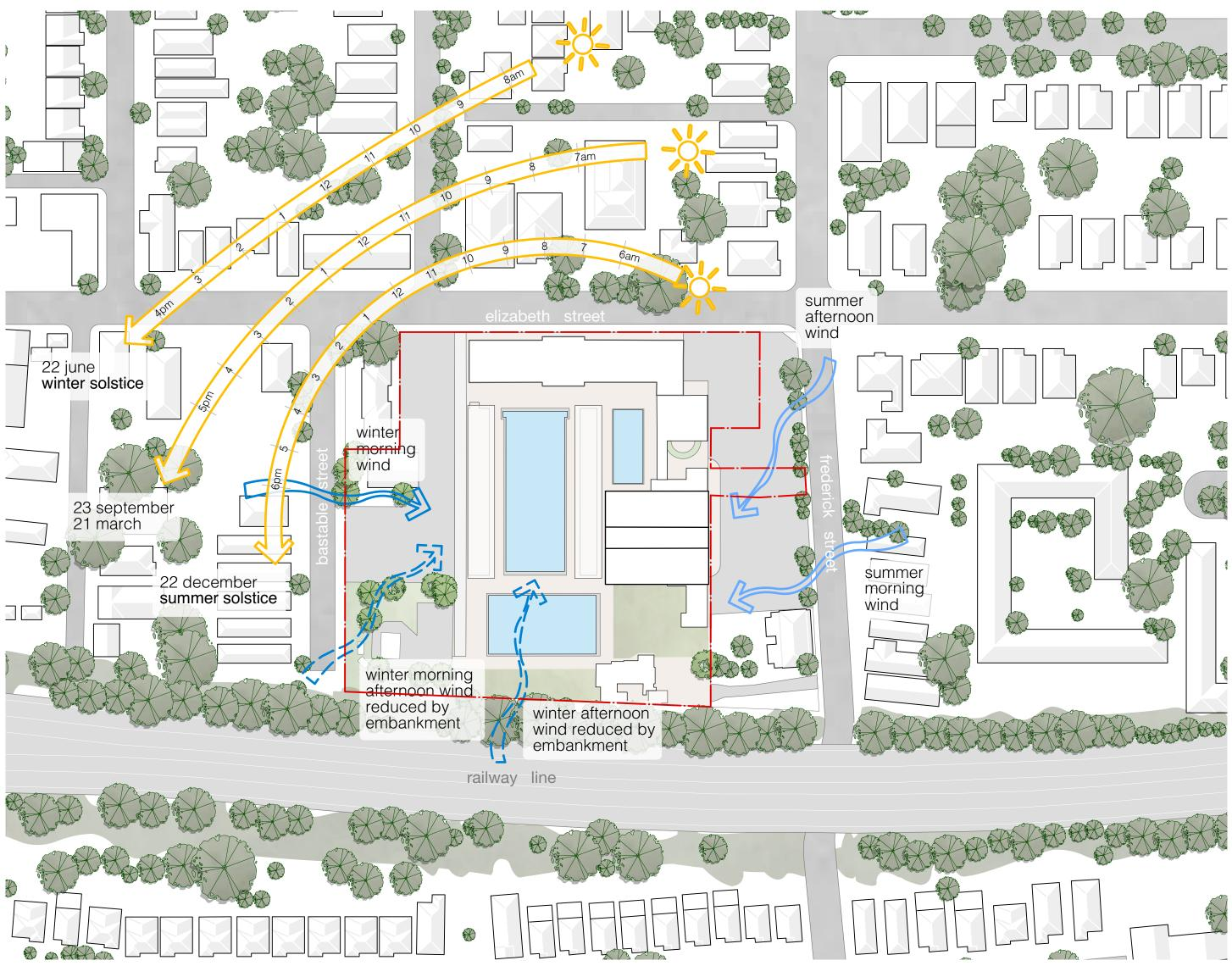




.

croydon station





parramatta

 $\sqrt{b_2}$

elizabeth street

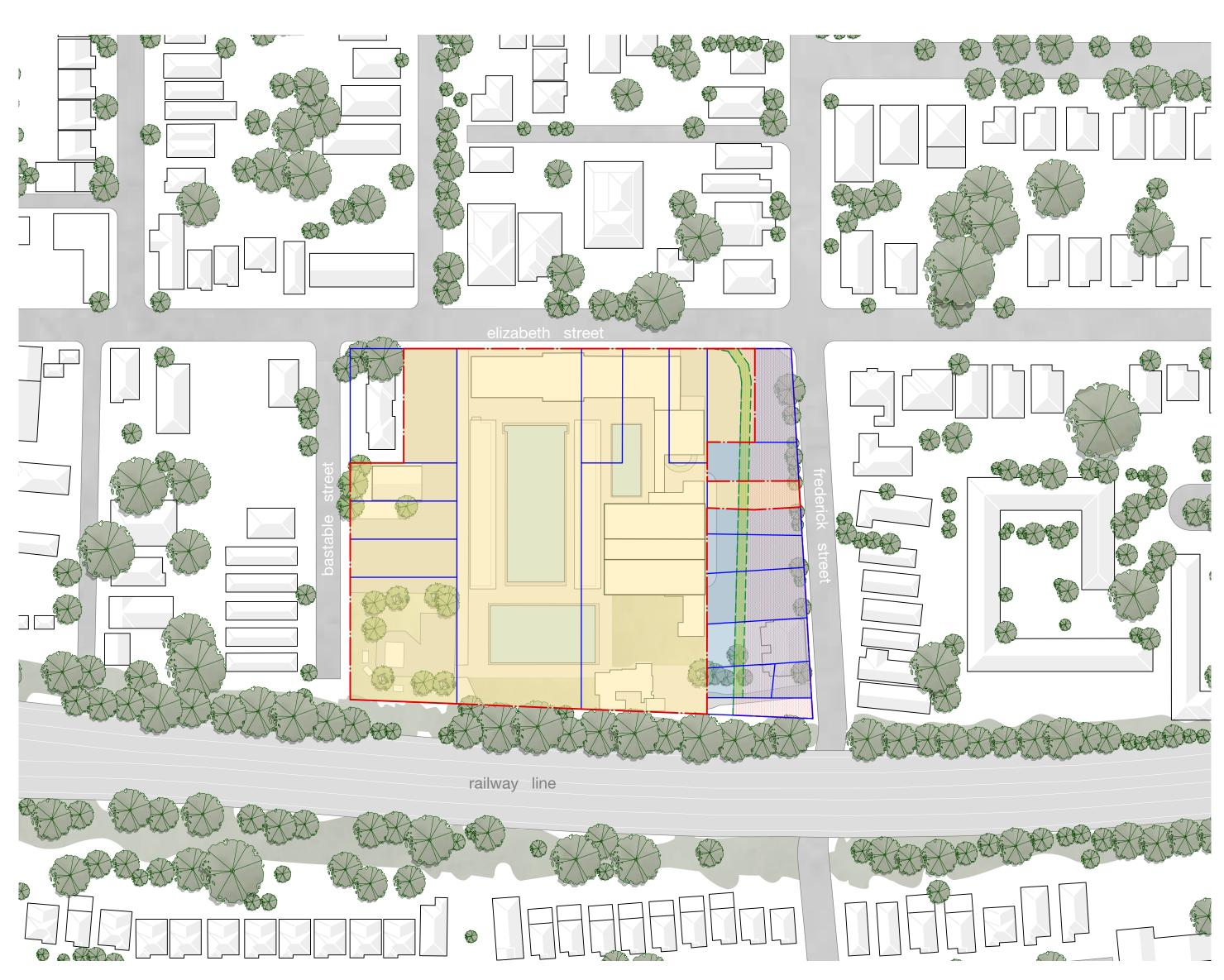
.

• •

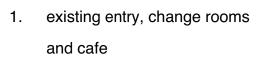




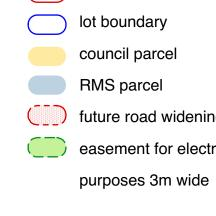
existing facilities



lot boundaries



- 2. existing 50m pool
- 3. existing grandstand
- 4. existing training pool
- 5. existing pool hall
- 6. existing water polo pool 7. existing plant room
- 8. existing plant room and residence
- 9. existing service access
- 10. existing stormwater channel
- 11. existing school bus drop off
- zone 12. existing frederick street carpark
- 13. existing bastable street carpark
- 14. existing park with play
- equipment and bbq area
- 15. existing gas meter
- 16. existing substation



site boundary Iot boundary council parcel RMS parcel future road widening easement for electricity




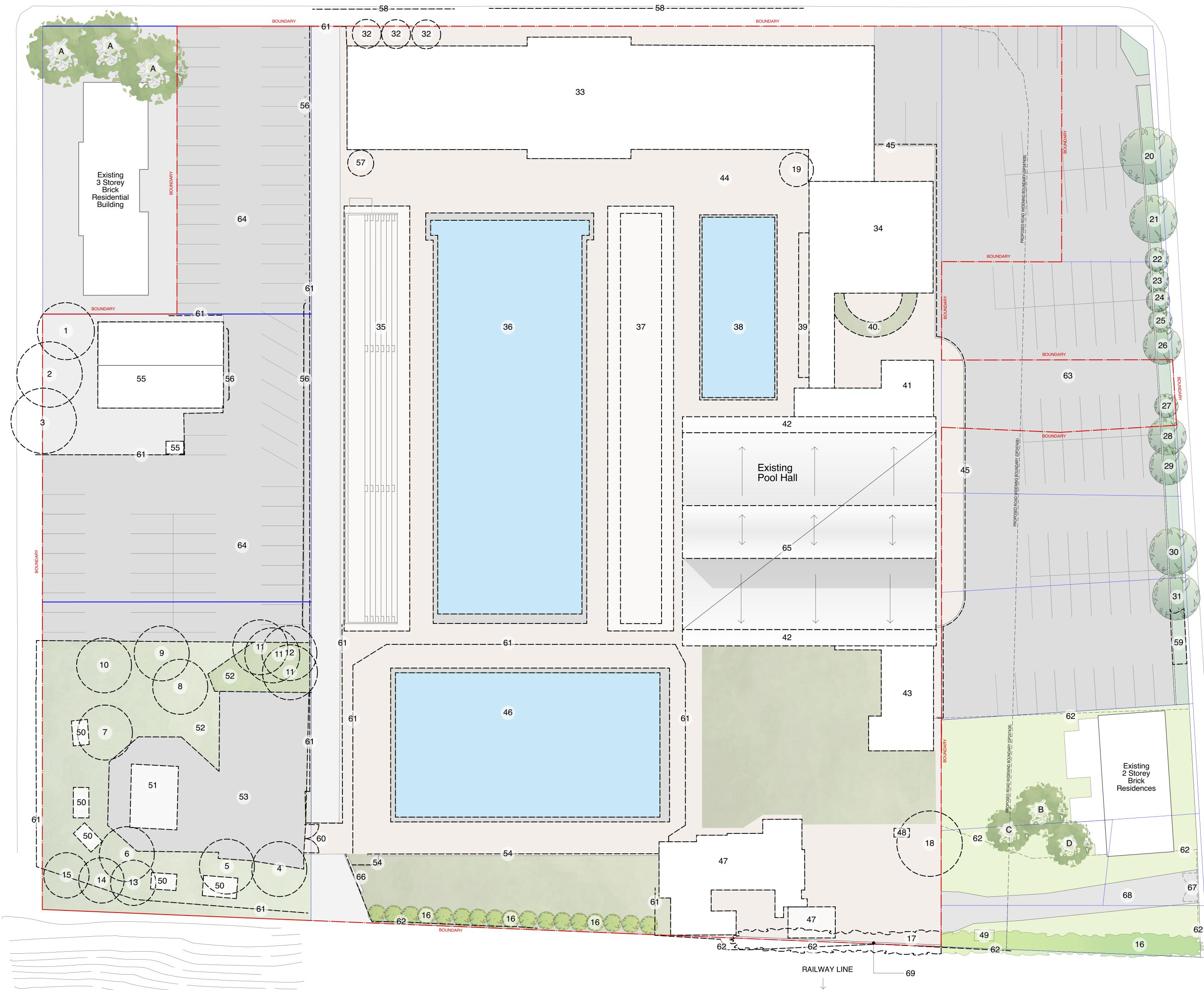
(1:1000 @ B1





brewster hjorth architects





APPROX RAIL TRACK



Demolition Works Note

	Site boundary
A - D.	Existing trees to remain
1 - 3.	Existing trees to be demolished
4 - 15.	Existing trees to be demolished
16.	Existing tree to remain
17.	Existing tree to be demolished
18.	Existing tree to be demolished
19.	Existing tree to be demolished
20 - 31. 32.	Existing trees to remain Existing tree to be demolished
33.	Existing entry + change rooms + cafe
00.	to be demolished
34.	Existing curved metal roof structure
	to be demolished
35.	Existing grandstand roof structure to be
	demolished, concrete slab to remain
36.	Existing 50m pool to be demolished
37.	Existing grandstand to be demolished
38.	Existing training pool to be demolished
39.	Existing concrete seating to be demolished
40.	Existing garden to be demolished
41.	Existing pool hall extension to be
	demolished
42.	Existing pool hall roof end to be demolished
43.	Existing plant room to be demolished
44. 45	Existing concourse to be demolished Existing retaining wall to be demolished
45. 46.	Existing water polo pool to be demolished
40.	Existing plant room + residence + garage to
<i>чг</i> .	be demolished
48.	Existing gas meter to be demolished
49.	Existing substation to remain
50.	Existing bbq area + concrete seating area to
	be demolished
51.	Existing play equipment to be demolished
52.	Existing grass and garden bed to be
	demolished
53.	Existing concrete pavement to be
	demolished
54.	Existing brick retaining wall to be
	demolished
55.	Existing single storey brick Bastable St Hall + metal shed to be demolished
56.	Existing bollards and armco barriers to be
50.	demolished
57.	Existing tank to be demolished
58.	Existing metal fence to be demolished
59.	Existing garden bed to be demolished
60.	Existing gate to be demolished
61.	Existing fence to be demolished
62.	Existing fence to remain
63.	Existing Frederick Street carpark line
	markings to be repainted
64.	Existing Bastable Street carpark line
	markings to be repainted
65.	Existing main pool hall roof structure to be
00	demolished
66. 67	Existing retaining wall to remain
67. 68	Existing fence and gate to be demolished
68. 69.	Existing service driveway to remain Existing retaining wall to remain
JJ.	

69.

Existing retaining wall to remain

(1:200 @ B1 0 2 4 6 8m 1:200

DA03 Demolition Plan



160 - 162 Elizabeth Street, Ashfield NSW 2131

Inner West Council



brewster hjorth architects

